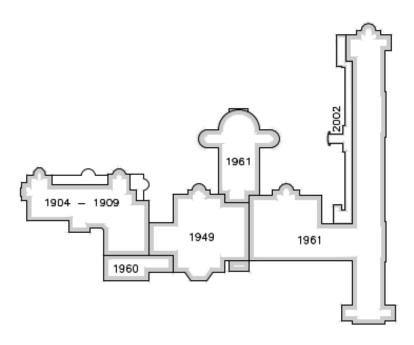
$\mathbf{Appendix}\ \mathbb{Q}$

Antonio Hall - Floor plan indicating stages and dates of construction



Source: Lewis &Barrow Ltd - Strengthening Options for buildings at 265 Riccarton Road, 26 January 2013. File 21303. Prepared for WellstarCo. Limited.

Aerial photograph showing extent of fire damage to Middle section and east Wing including chapel, linking block and accommodation wing.



Source - Letter dated 22 December 2021, Miyamoto to Murray Withers, 265 Riccarton Road – Antonio Hall building – Post-fire structural inspection. Project Number 210611

Aerial photograph showing extent of fire damage to original homestead



Source - FENZ Memo, Fire Hazard 265 Riccarton Road, 8 November 2021 From Bruce Irvine, Senior Advisor Risk Reduction to Shane Bruyns, Christchurch City Council and Murray Withers (Wellstar Company Ltd) Owners representative.

Photographs of damaged chapel - 2019




Source: Council Property Files - 5 August 2019

Photographs of damaged chapel - 2021






Source: Council Property files - Brendan Smyth, 2021



Fire damage to accommodation wing roof and gable ends. CCC drone footage, March 2024.





Fire damaged chapel. CCC drone footage, March 2024.