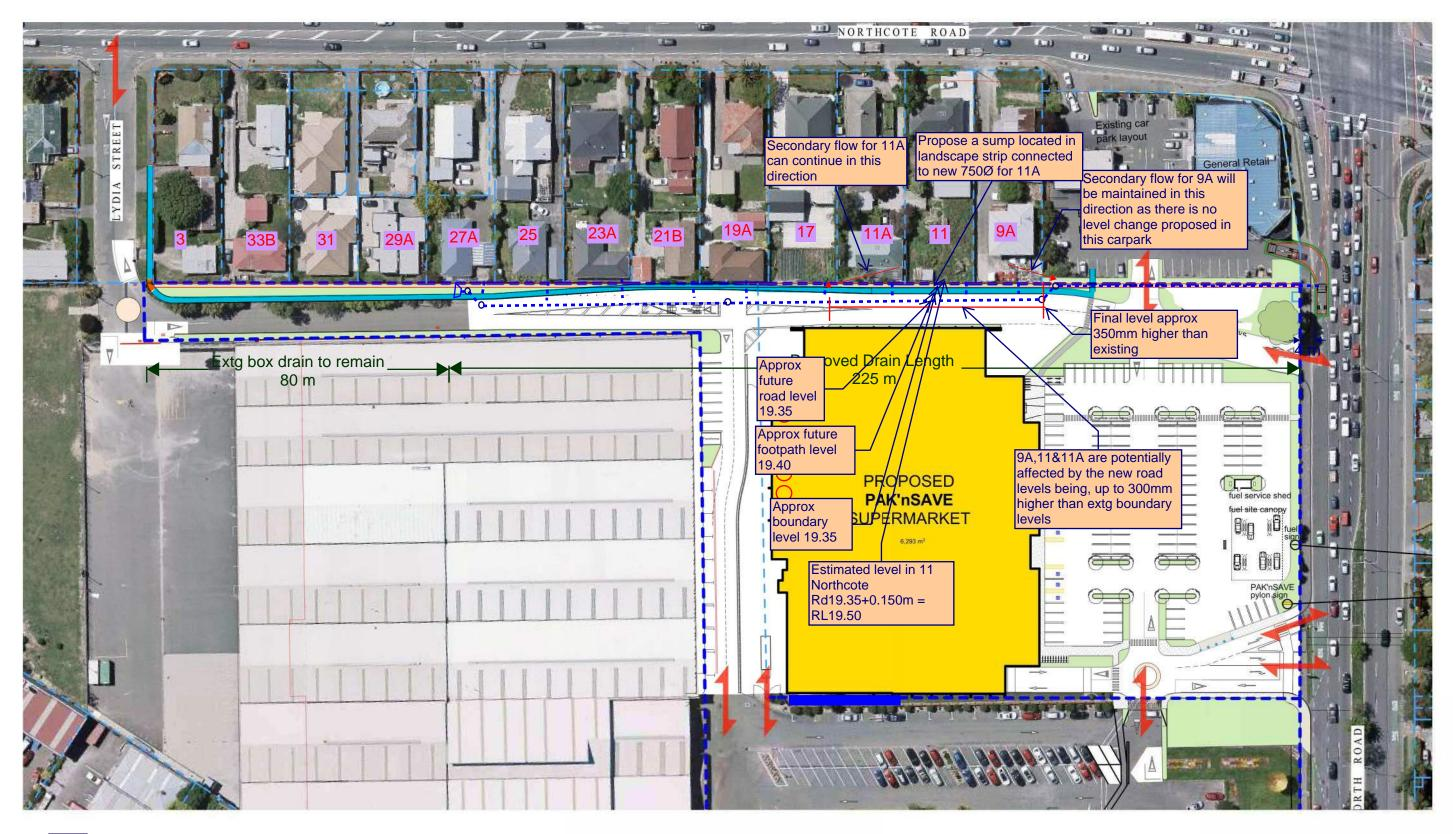


Secondary Flow Paths



Key

Proposed Boardwalk

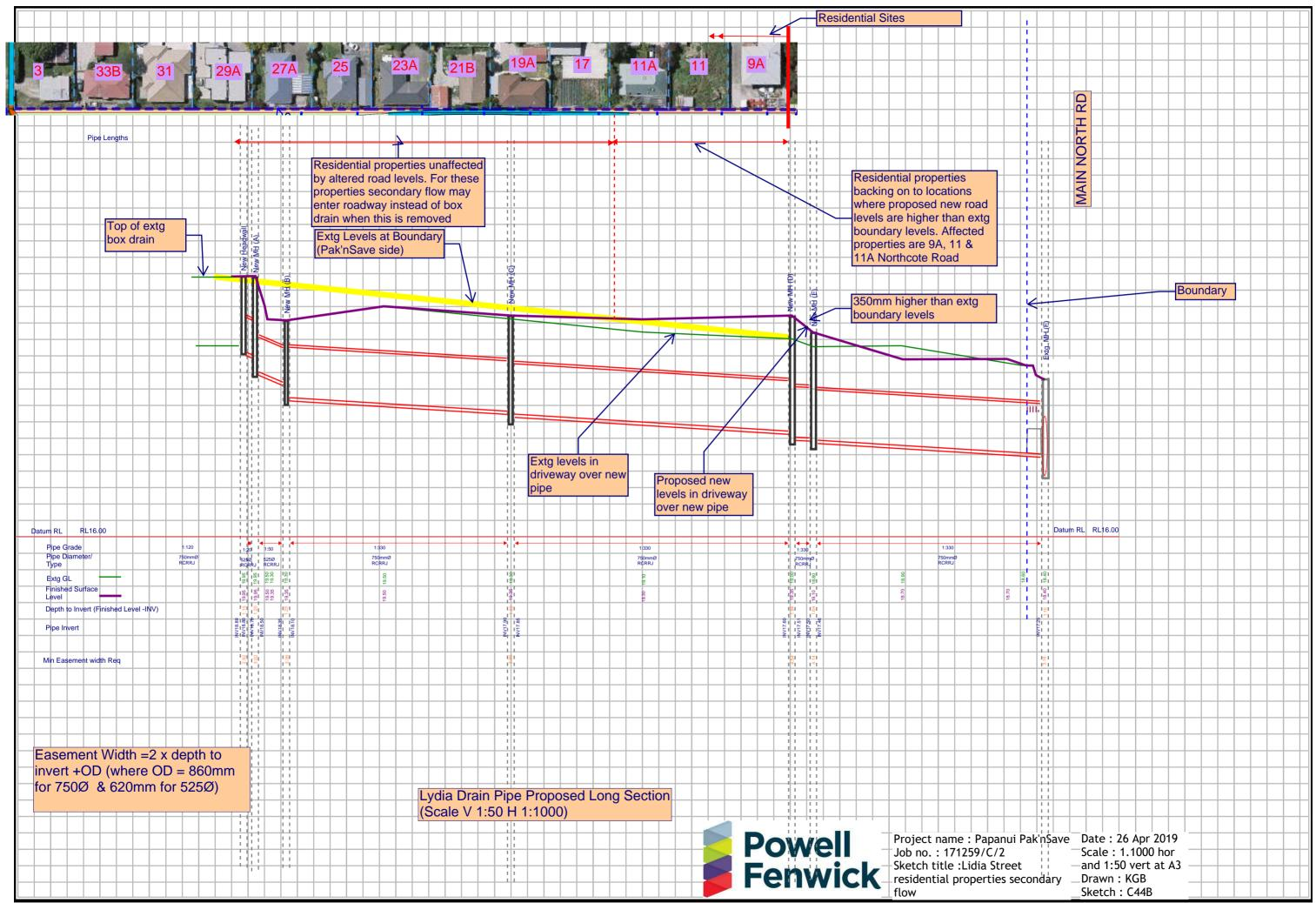
Proposed Asphalt or Concrete Footpath

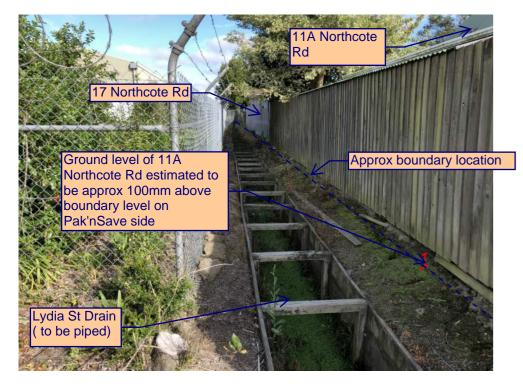
Proposed New Pipework



Project name : Papanui Pak'nSave Date : 26 Apr 2019 Job no. : 171259/C/2 Sketch title : Secondary Flow affects Lydia St Residential Properties

Scale : 1:1000 @ A3 Drawn: KGB Sketch : C44A





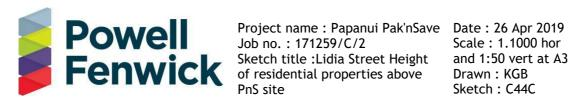
11A Northcote Rd Extg Boundary (view looking west)





17-19A Northcote Rd, Extg Boundary (view looking Northwest)

11 Northcote Rd Extg Boundary (view looking east)



and 1:50 vert at A3



Flood risk in these private properties is likely to be reduced due to raised ground levels in the site preventing water from the greater FMA entering the sites. Piping also contains the flow in the current open drain meaning it cannon overspill into these sites.

Proposed area for development. -Finished floor level and ground levels will be built up, to above 1:200 yr flood event. -Proposed Hardstand Area post development will not be significantly increased so no additional stormwater runoff will be generated from the site



arge warehouse (not wined by Foodstuffs)

es (owned b

Extent of Jeninsular Jonsidered Or Jossessment

atying Fields &



lary flow I via vned site







Site is toward the end of a "peninsular" within the Christchurch City Plan (CDP) FMA reducing the affect of locally raising ground levels within the site. (excerpt taken from CDP FMA)

KEY



Christchurch District Plan Flood Management Area (FMA)



171 Main North Road (site) Approximate Legal Boundary



Development area to be built up higher than 1:200 yr Flood Level

Secondary Flow Post Development



Project Name : Papanui Pak'nSave Job no. : 171259/C/2 Sketch Title :Assessment of Effect of Proposed Development on Surrounding Properties from Flood Management Perspective. Date : 24 May 2018 Scale : NTS @ A3 Drawn : KGB Sketch : SK1



