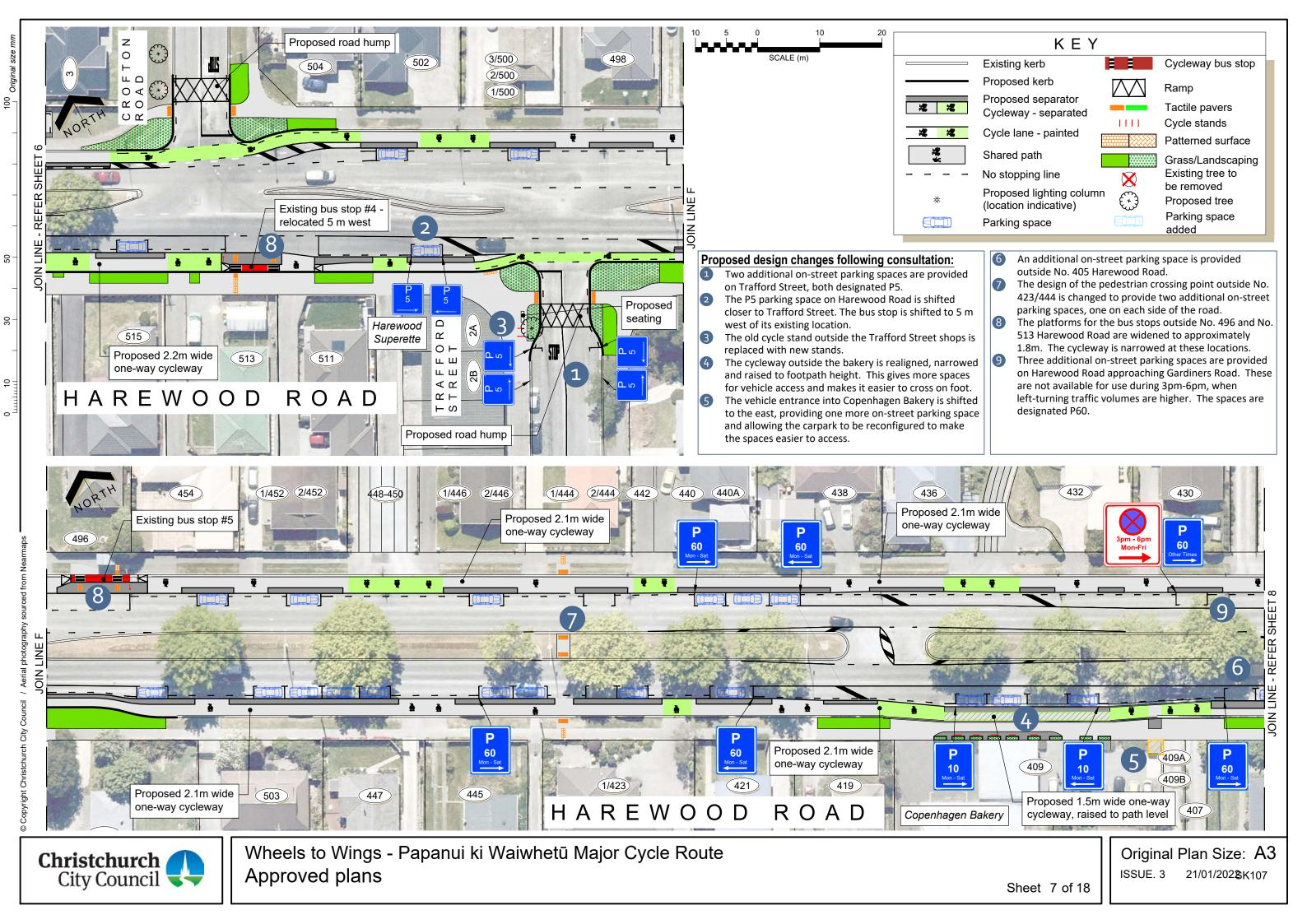


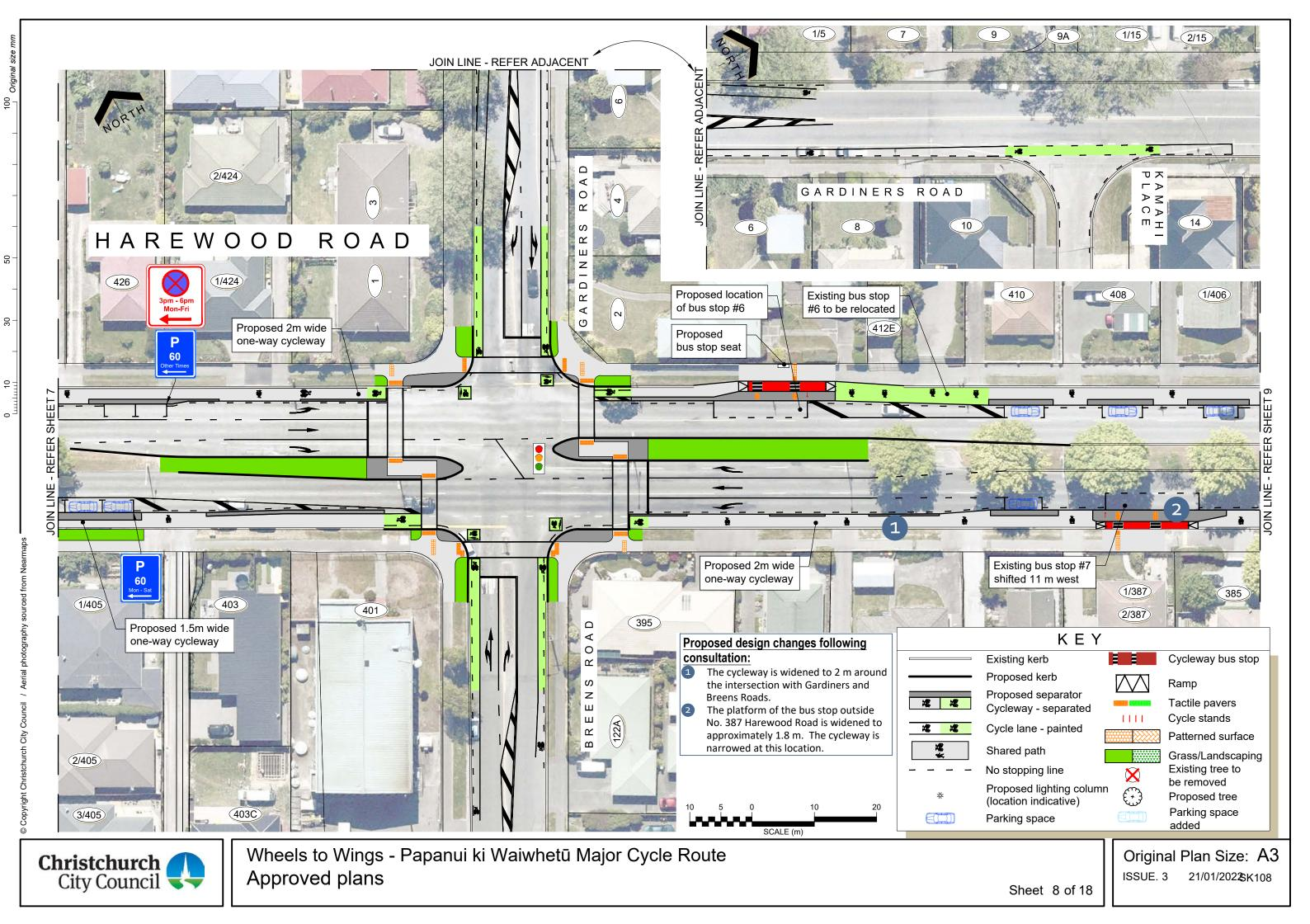
Christchurch City Council

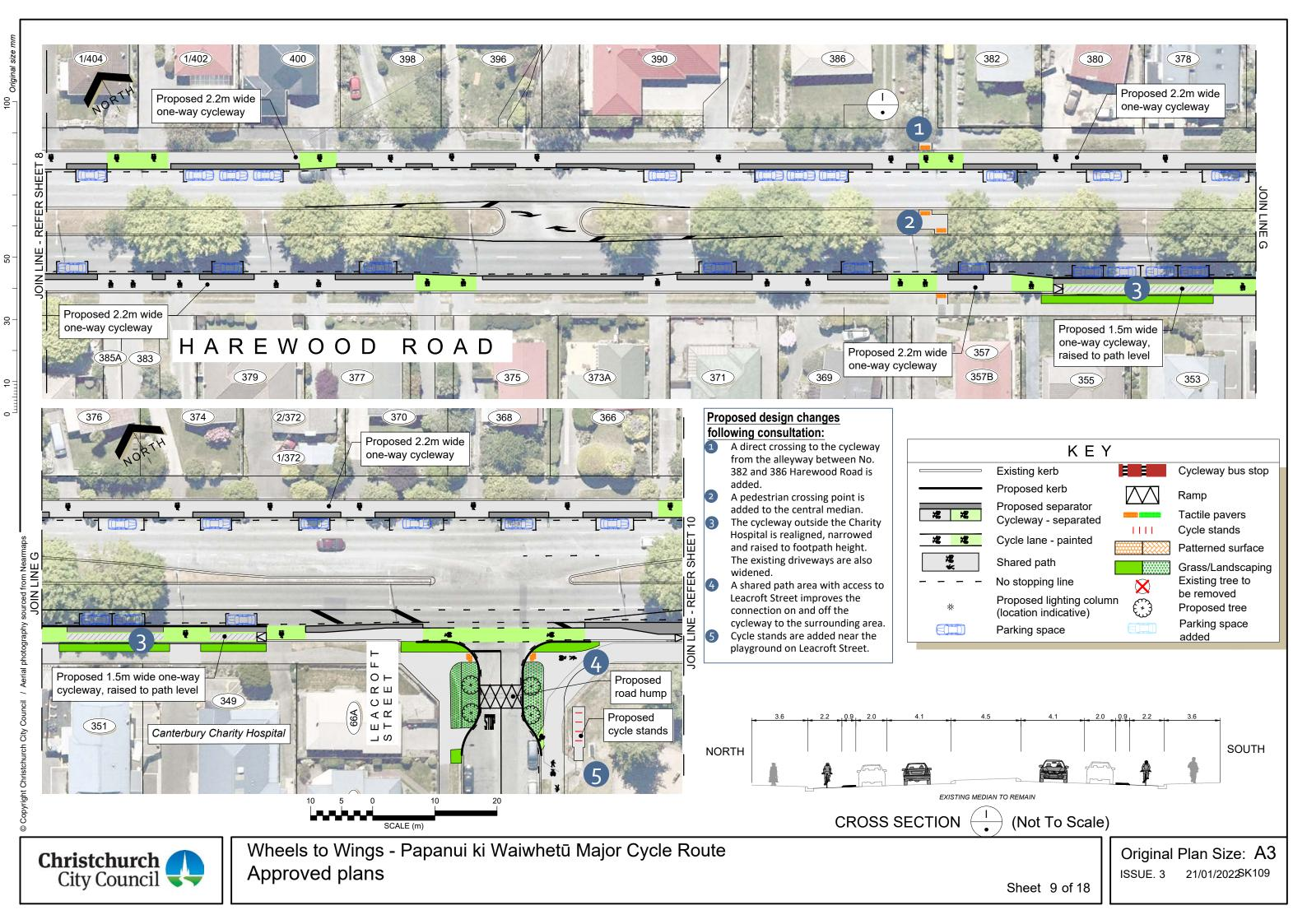
Approved plans

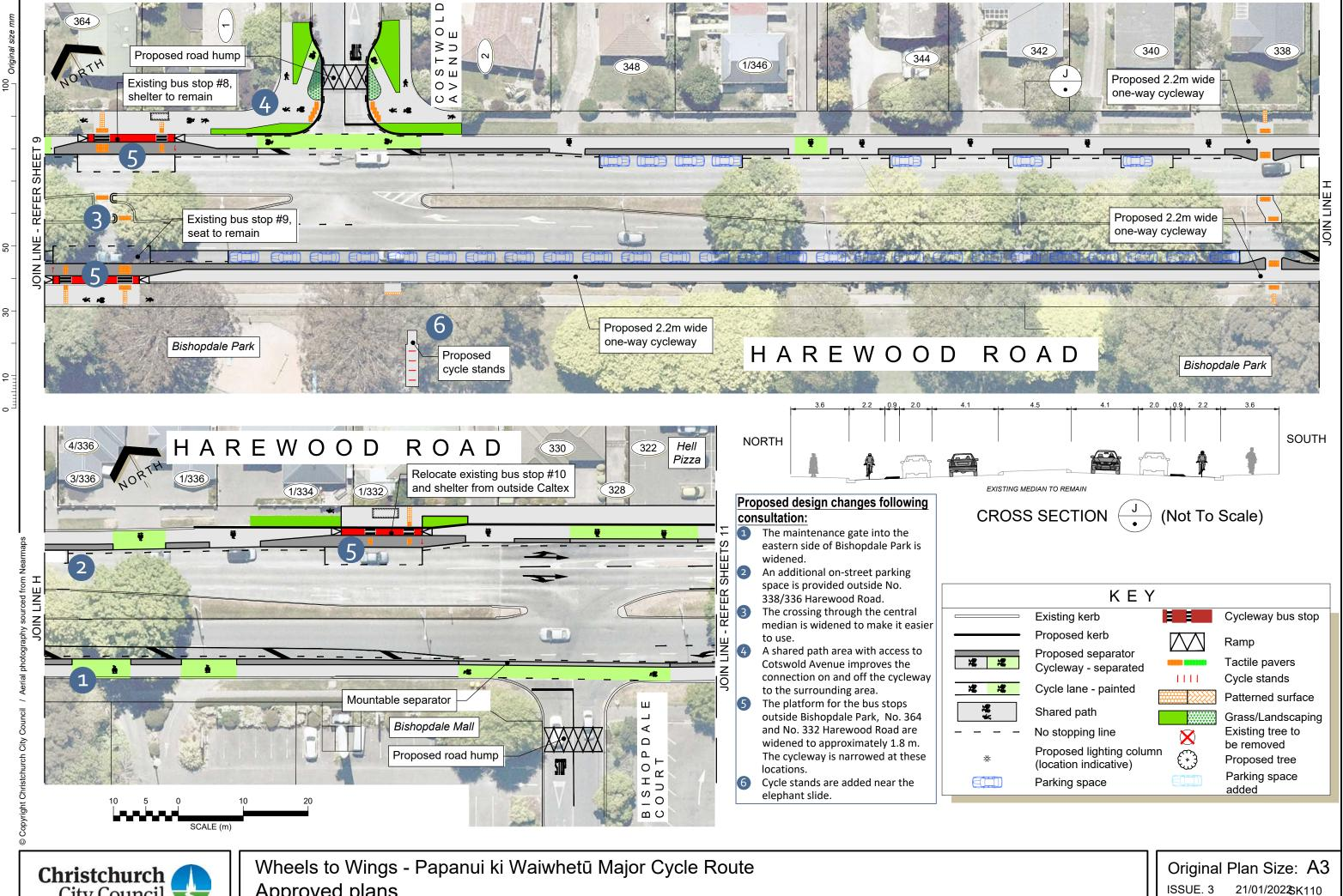
Sheet 6 of 18

ISSUE. 3 21/01/2023K106





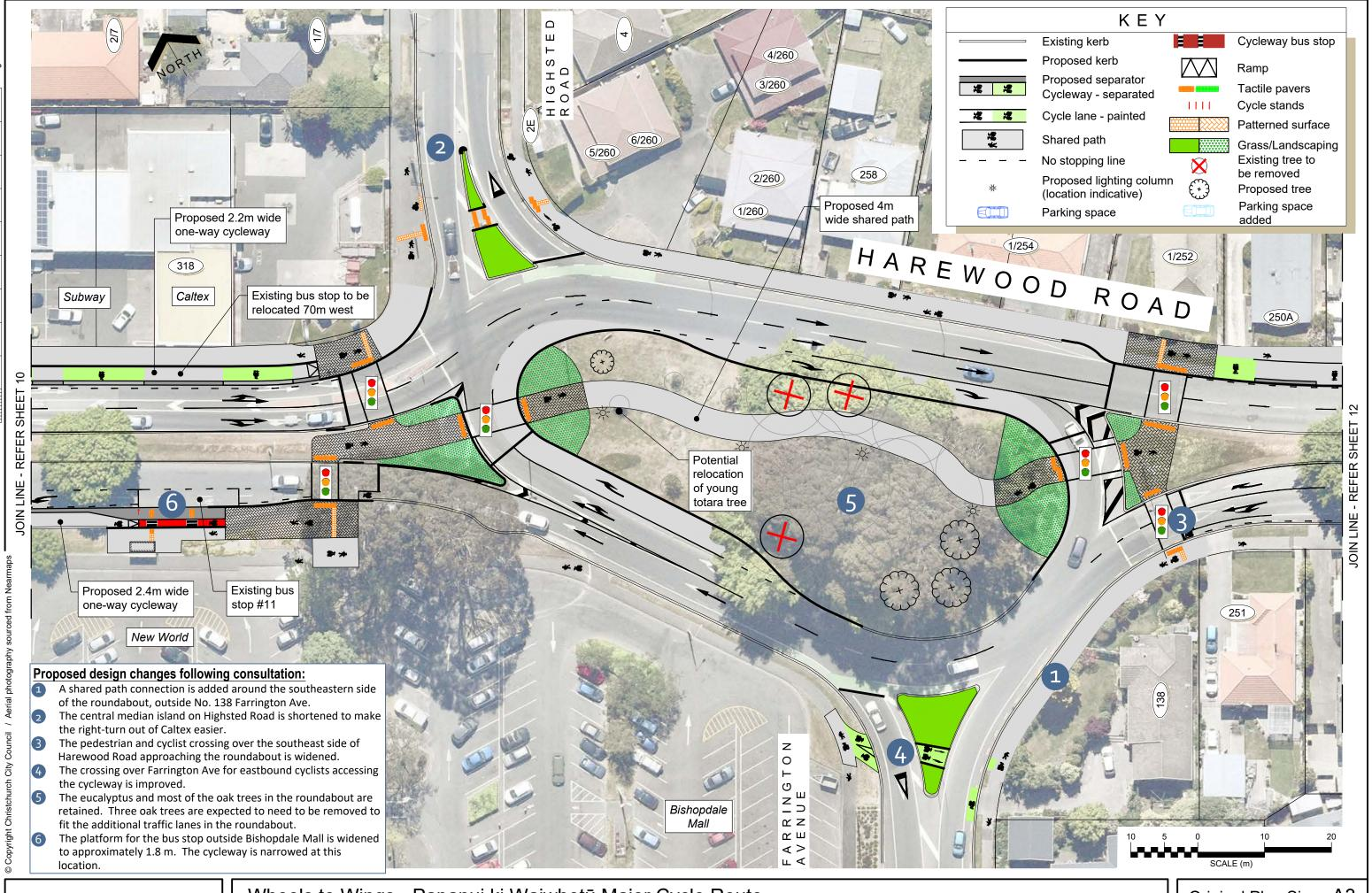




Christchurch City Council

Approved plans

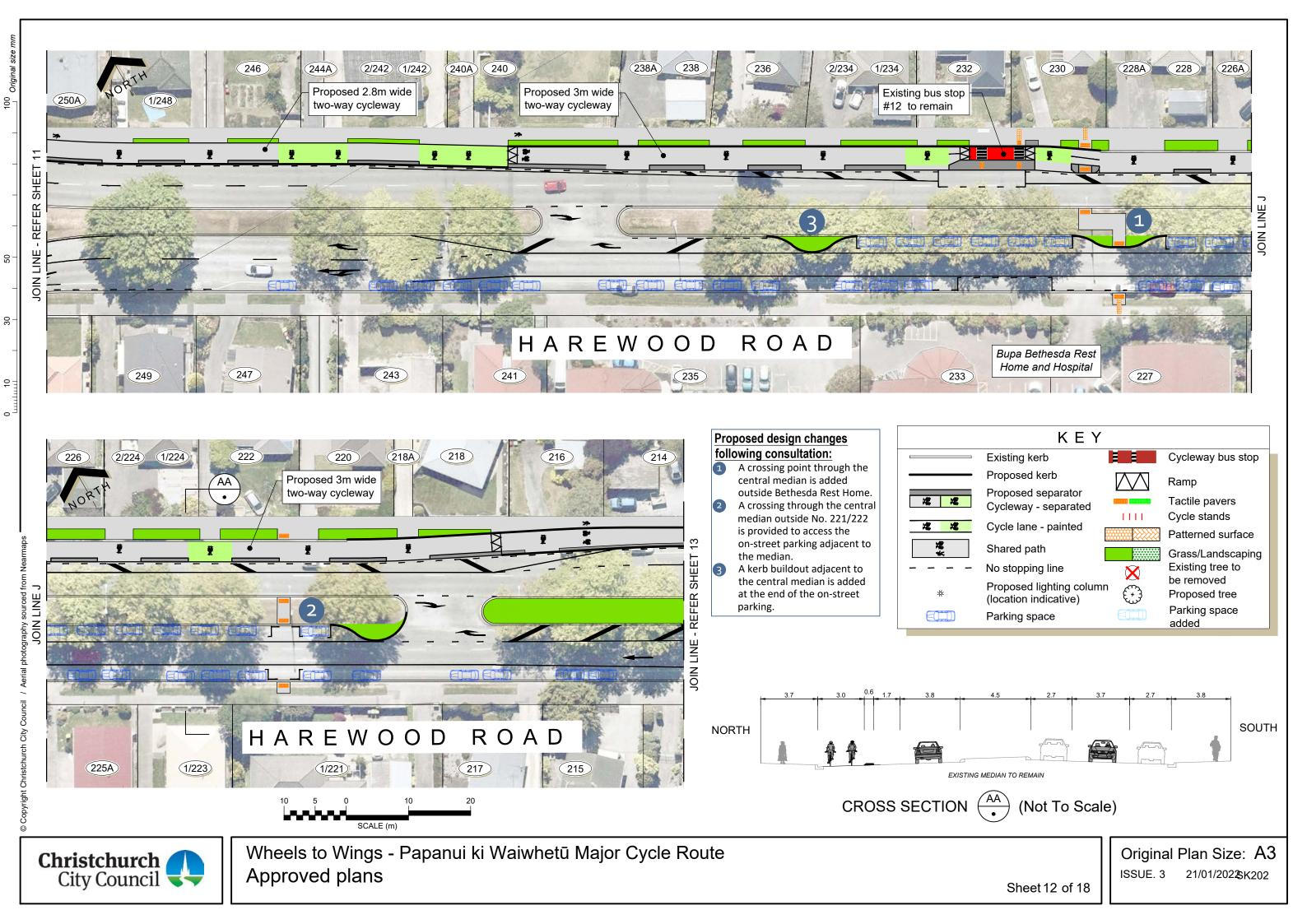
Sheet 10 of 18

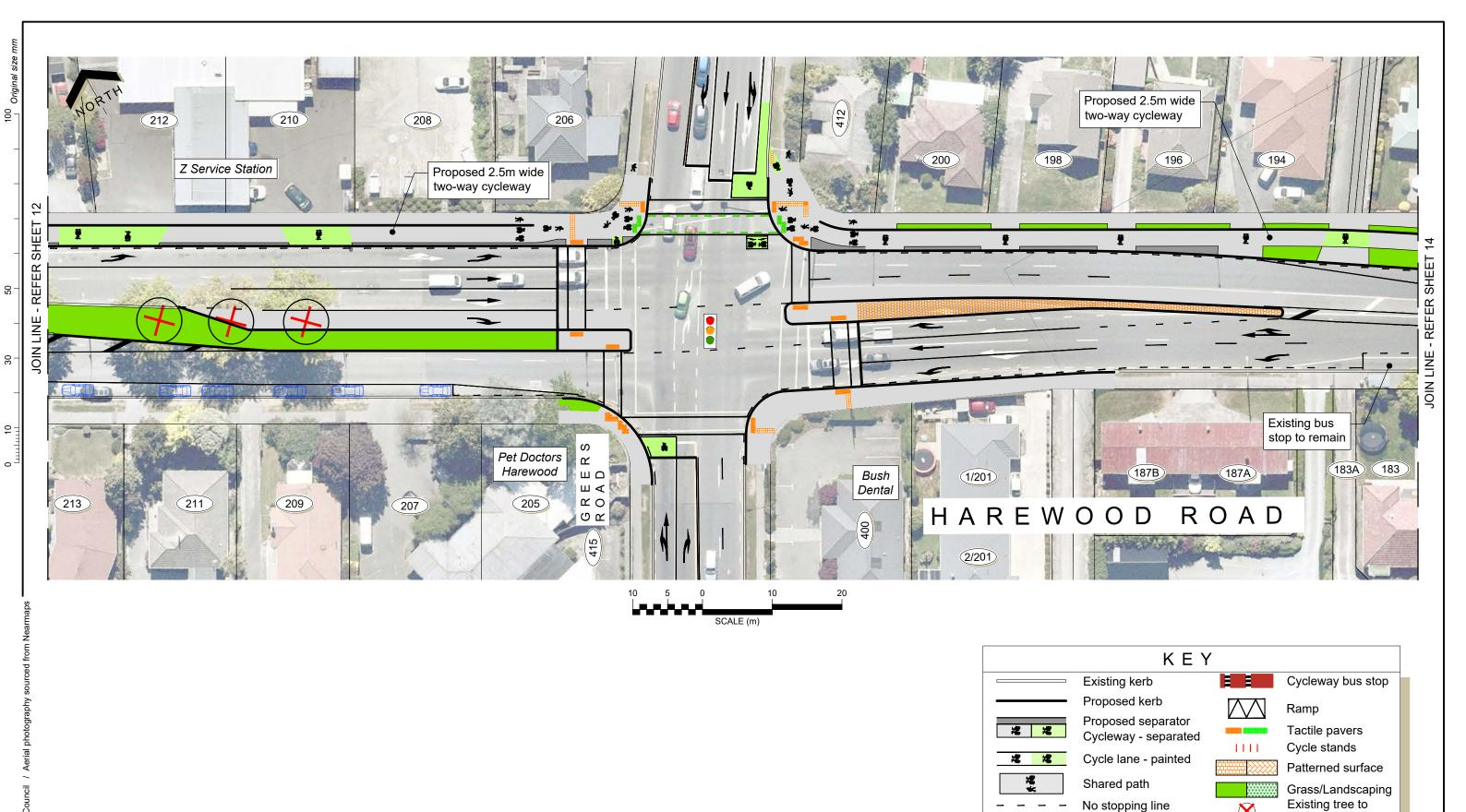




Wheels to Wings - Papanui ki Waiwhetū Major Cycle Route Approved plans

Original Plan Size: A3
ISSUE. 3 21/01/2023sK201







Wheels to Wings - Papanui ki Waiwhetū Major Cycle Route Approved plans

Original Plan Size: A3

be removed

added

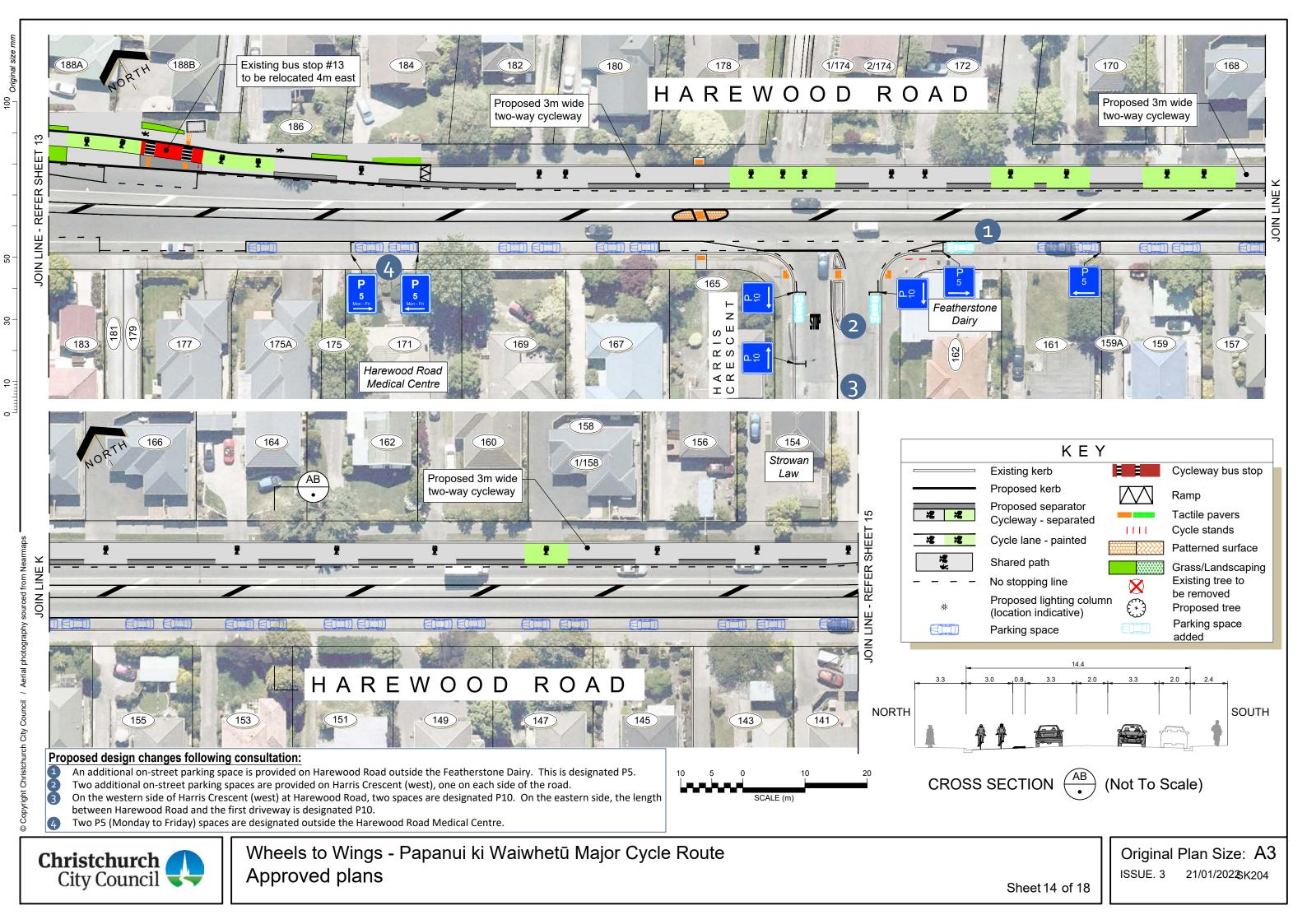
Proposed tree

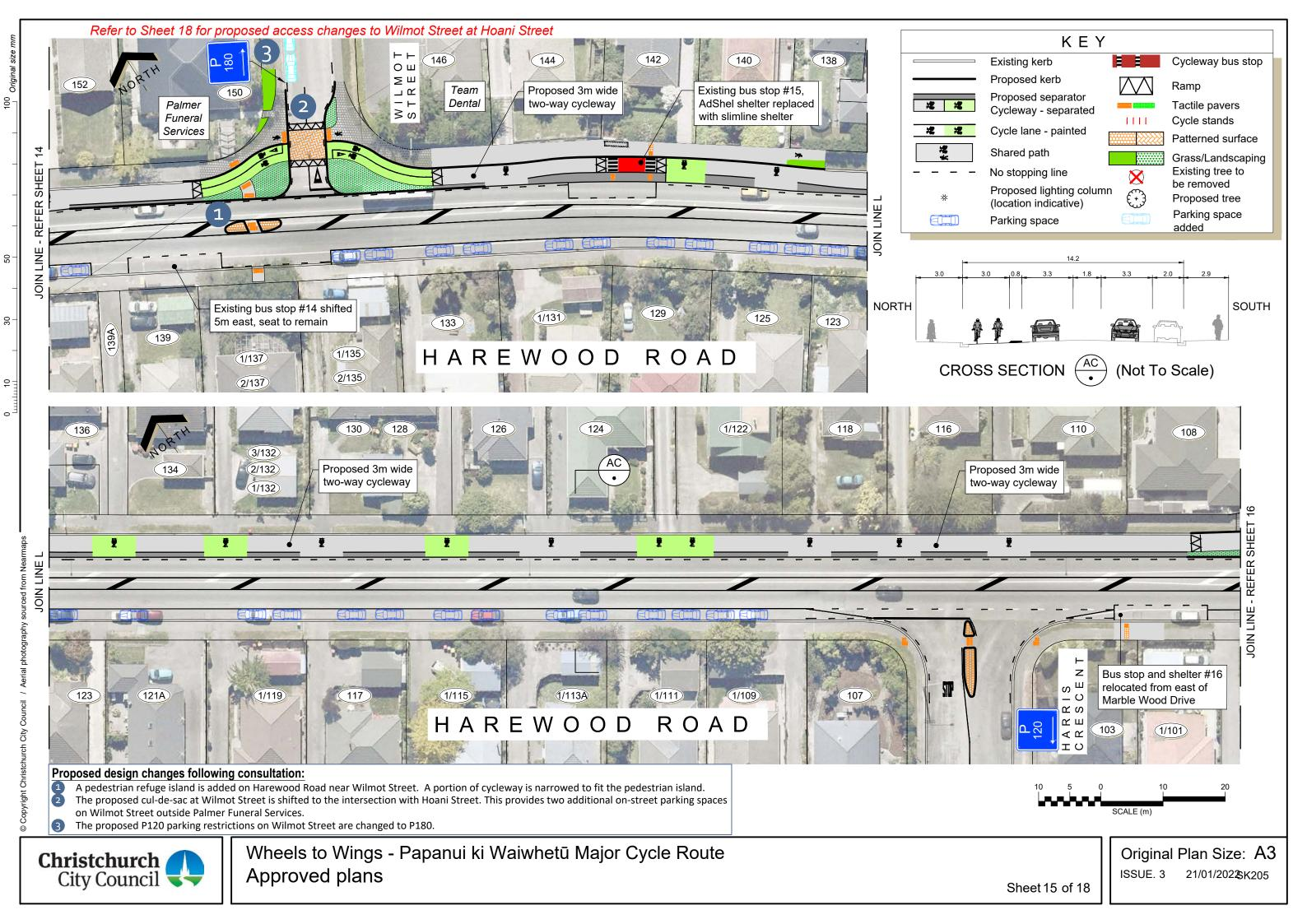
Parking space

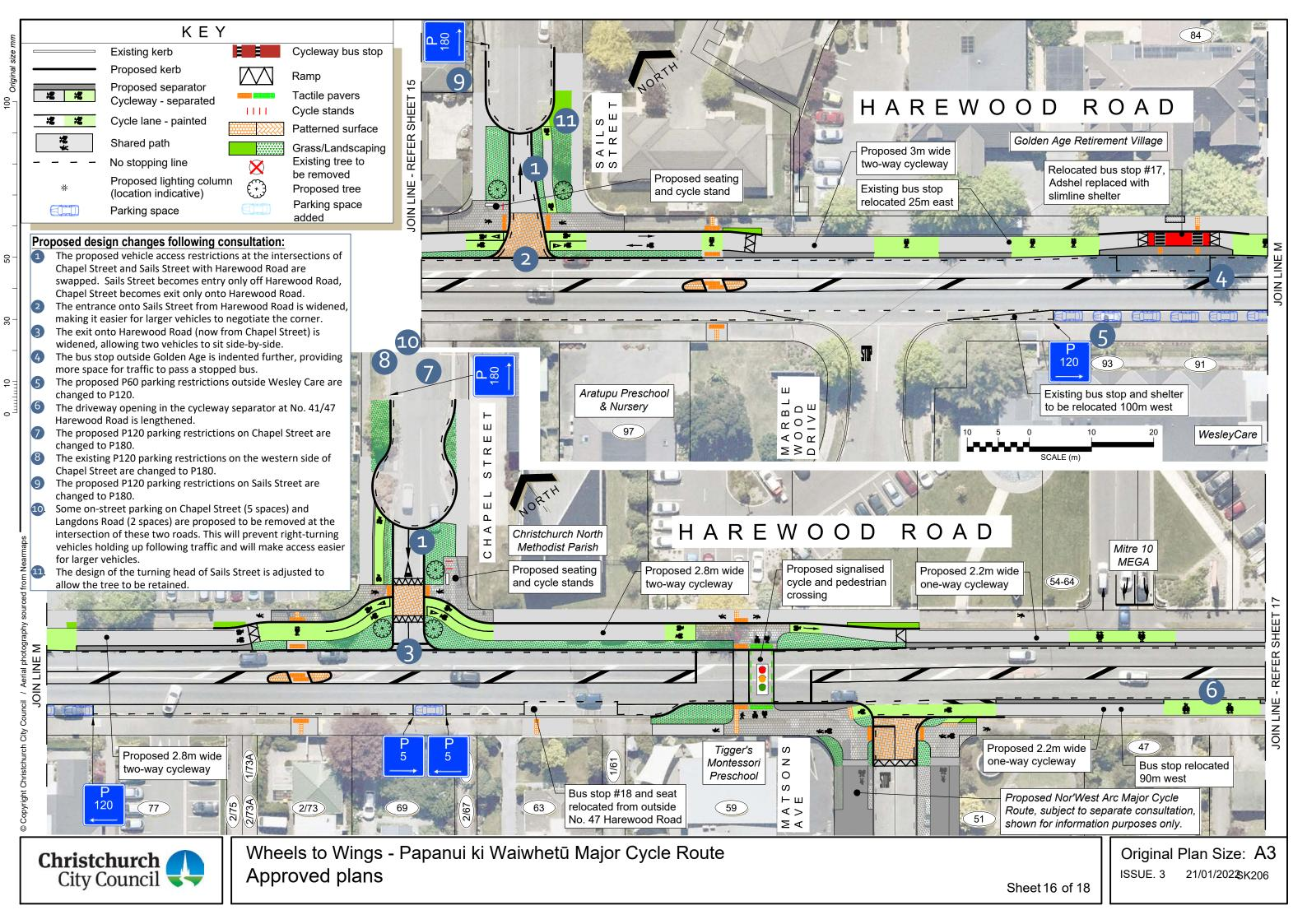
Proposed lighting column

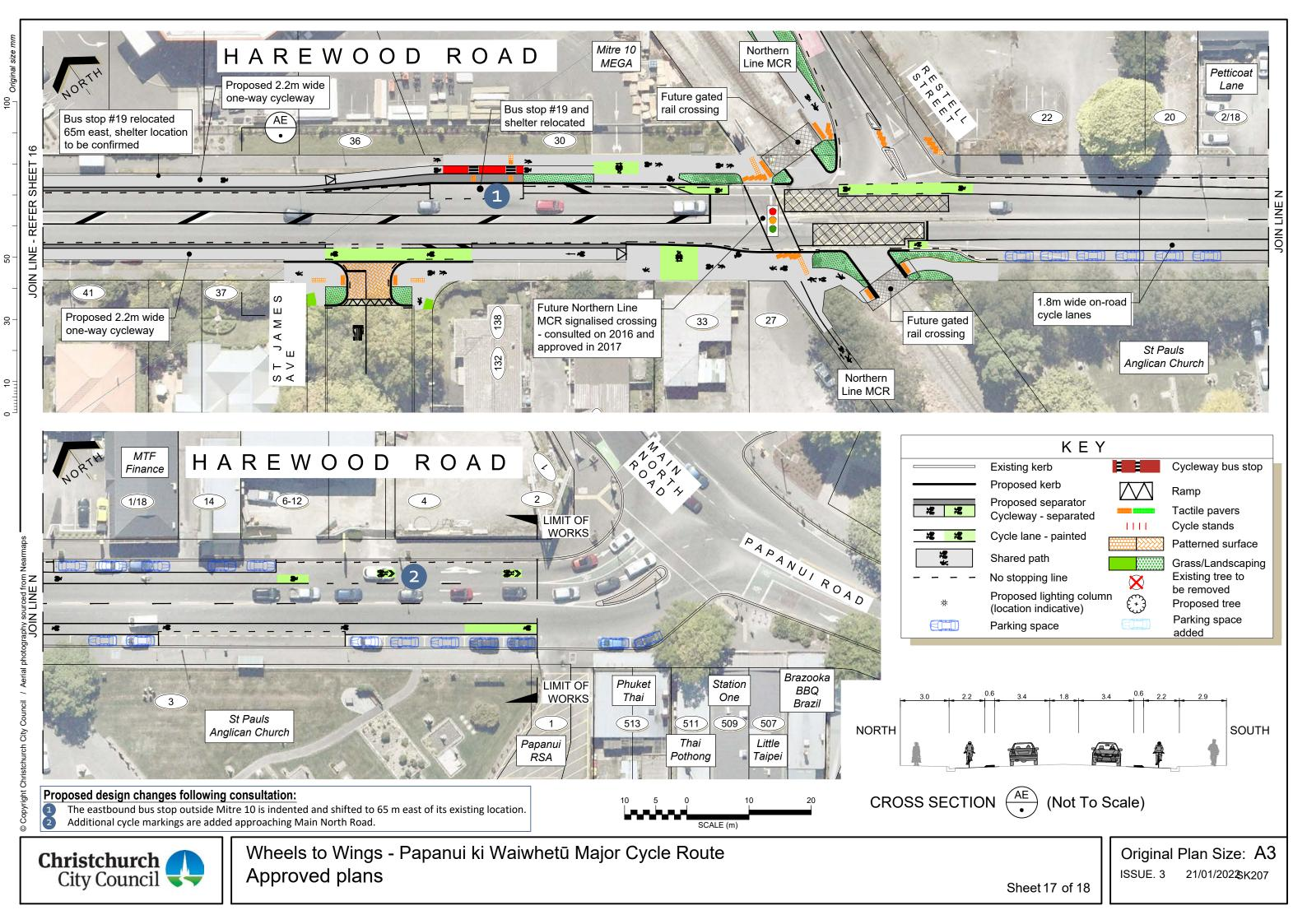
(location indicative)

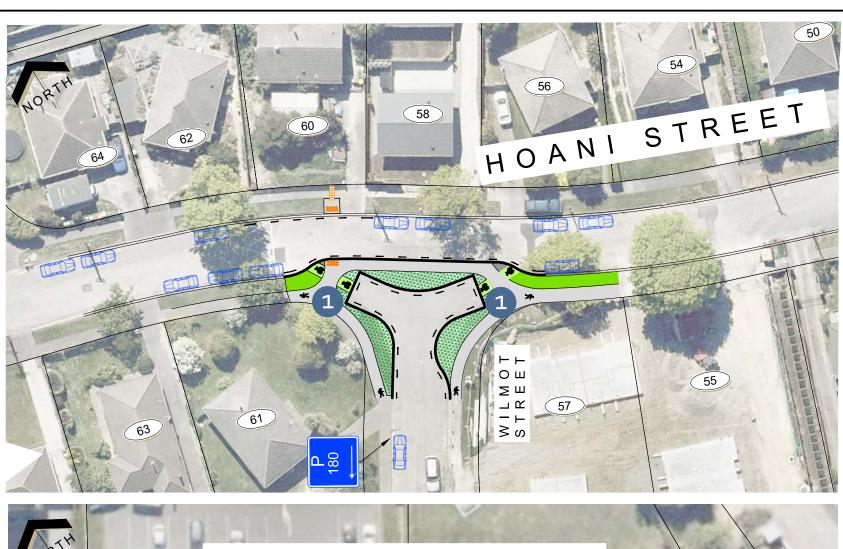
Parking space



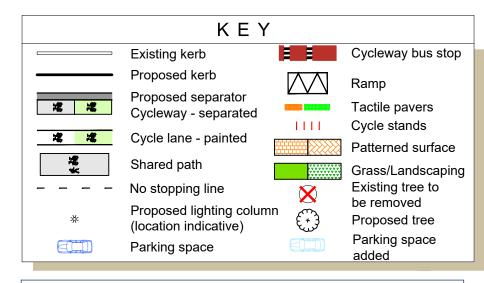












## Proposed design changes following consultation:

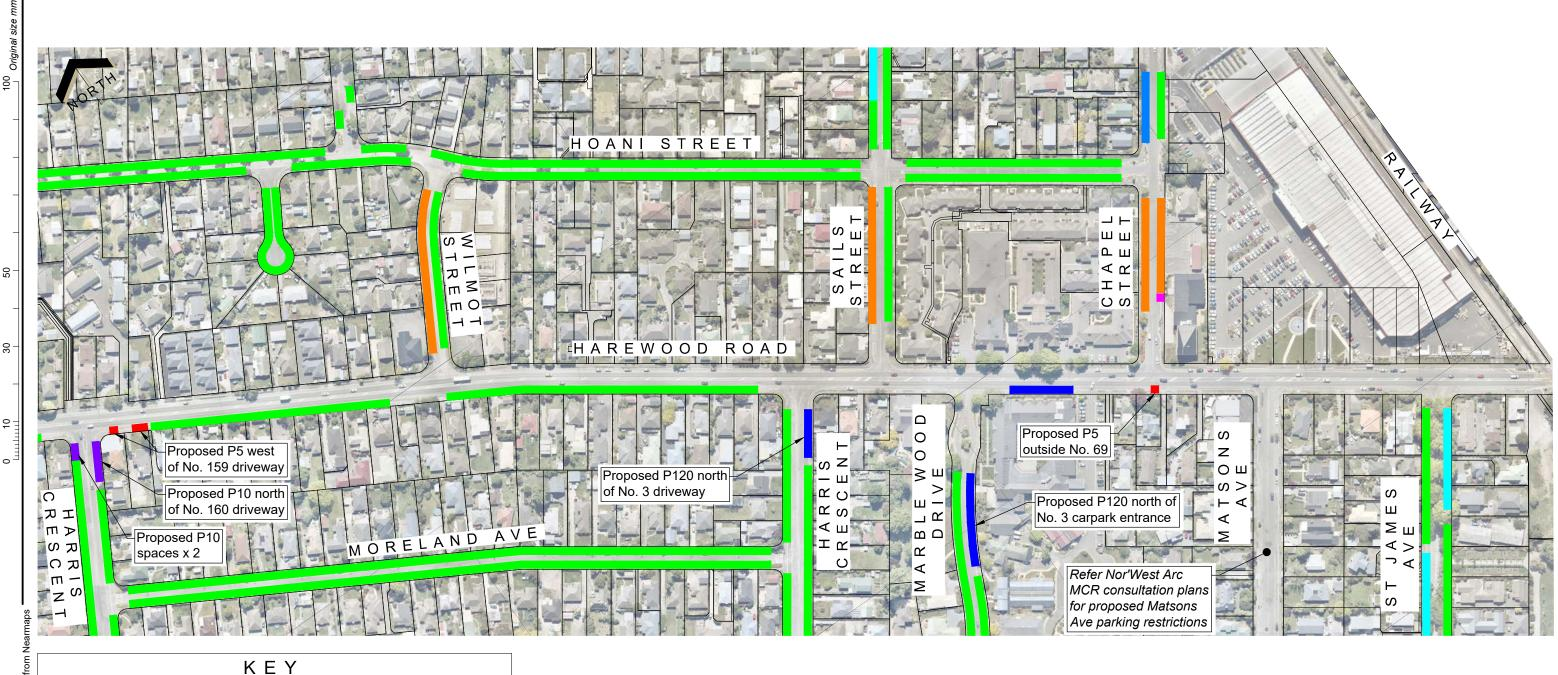
The shared path areas where Wilmot Street intersects with Hoani Street are replaced with direct cycle connections to the roadway.

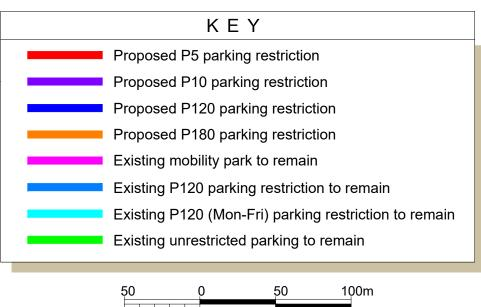
10 5 0 10 20 SCALE (m)



Wheels to Wings - Papanui ki Waiwhetū Major Cycle Route Approved plans

Original Plan Size: A3





## Notes:

- 1. Parking time restrictions apply 8am-6pm, Monday to Sunday, unless otherwise stated.
- Areas without coloured lines have no on-street parking - refer updated cycleway consultation plans for proposed changes to Harewood Road and side streets.
- 3. Private parking is not shown.



## PAPANUI AREA

Parking time restrictions (Wheels to Wings Major Cycle Route)
Approved plans

Original Plan Size: A3

ISSUE. 3 21/01/2022 SK200