

encourage lower driving speeds. users. Narrowing the existing road to make room for the cycleway will A 40km/h speed limit along the entire route will improve safety for all road

Slower speeds

lights. Check the plans for the proposed locations of the new street lights. cycleway safer and easier to use after dark. This will include installing new street Street lighting will be upgraded where required along the route to make the





Detailed plans, including parking options, are available online

to provide easy access to the shops

In areas close to schools and shops we are proposing time restricted parking,

- Option B (shared path) 129 car parks removed (30%)
- Option A (two-way cycleway) 199 car parks removed (46%)
 - Aorangi Road
- Option B (two-way cycleway) 123 car parks removed (46%)
- Option A (one-way cycleway) 143 car parks removed (54%)

parking but removes some trees, which will be replaced further north on parking. On Aorangi Road, the shared path design (Option B) keeps more users. However, a two-way cycleway on Ilam Road (Option B) will keep more One-way cycleways (Option A) are considered safer and more intuitive for all

accommodate the cycleway without this. options have some level of parking loss, as the roads aren't wide enough to to remove as little on-street parking as possible. However both proposed We know parking is important to residents and businesses, so we've tried

Darking options



undertaken prior to the cycleway work beginning. protect the power lines. This is not part of the cycleway project and may be Additional Silver Birch trees along Aorangi Road may need to be removed to

For each tree removed, two new ones will be planted in the nearest suitable

along the route, increasing to 39 if the shared path (option B) is chosen for to make room for the new cycleway. Up to 20 trees will need to be removed A number of mature trees, predominantly Silver Birch, will need to be removed

Tree removal and replacement



the silver birch trees along this stretch of road and people walking and biking would Aorangi Road. This keeps on-road parking on Aorangi Road but we'll need to remove This option includes a shared path for cyclists and pedestrians on the west side of

two-way shared path

Option B Aorangi Road (Ilam Road to Brookside Terrace)

separates people biking from people walking but removes most on-street parking This option includes a two-way cycleway on the west side of Aorangi Road and

two-way cycleway Option A Aorangi Road (Ilam Road to Brookside Terrace)

look for cyclists coming from either direction. for more on-street parking. However, people turning across the cycleway will need to This option includes a two way cycleway on the western side of Ilam Road and allows

Option B Ilam Road – two-way cycleway

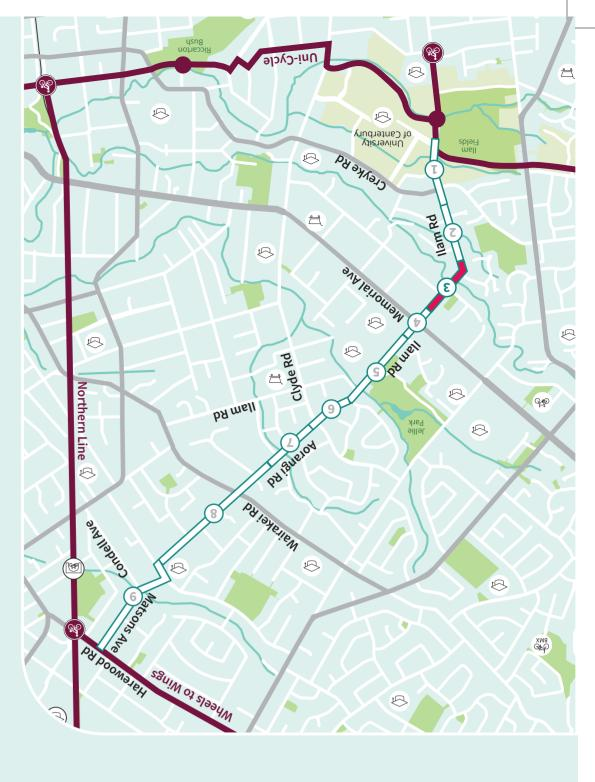
safer and more intuitive for all users as cyclists are travelling in the same direction This option includes one-way cycleways on each side of the road and is considered

Option A Ilam Road - one-way cycleway

We're seeking public feedback on the cycleway including the following options:

are likely to require an additional \$1million of Council funding. Government funding. However, if the Option A scenarios below are both selected, they University to Jellie Park and Harewood Road. This section has received \$10.5million in the University of Canterbury is nearing completion. This final section will connect the Construction of the Nor'west Arc cycleway between Princess Margaret Hospital and

Nor'west Arc Cycleway – Section Three



How to give us your feedback

You can provide your feedback until **12 October 2021** in a number of ways. Let us know your preferred options and please remember to include your full name and address (see note below).

- Fill out our online form at ccc.govt.nz/haveyoursay
- Email: cycleways@ccc.govt.nz with 'Nor'west Arc' in the subject line.
- Mail for free to:

Freepost 178 Attention: Tessa Zant Public Information & Participation Unit

Christchurch City Council PO Box 73016, Christchurch 8154

Deliver to: Te Hononga Civic Offices, 53 Hereford Street, or at drop-in sessions.

We require your contact details as part of your feedback – it also means we can keep you updated throughout the project. Your feedback, name and address are given to decision-makers (Council) to help them make their decision. Feedback, with names only, go online when the decision meeting agenda is available on our website. If requested, feedback, names and contact details are made available to the public, as required by the Local

Government Official Information and Meetings Act 1987. If there are good reasons why your details and/or feedback should be kept confidential, please contact our Engagement Manager on (03) 941 8999 or 0800 800 169 (Banks Peninsula).

Drop in sessions*

Come and talk to the team about the proposed cycleway

New Generation Church, 309 Clyde Road (corner Aorangi Road)

Monday 20 September, 4.30pm – 6pm

Cobham Intermediate School, 294 Ilam Road Thursday 23 September, 3pm – 5.30pm

*These sessions may need to be postponed or cancelled if COVID alert levels change. Under current guidelines, 50 people will be allowed inside the venue at one time and attendees will need to stay 2 metres apart. Please scan/sign-in and wear a mask.

Can't make these meetings?

If there is a community meeting you would like us to attend, please let us know. You can also phone any time to speak with us directly about the project.

Senior Engagement Advisor, Tessa Zant

6 03 941 8935

tessa.zant@ccc.govt.nz

If you don't have access to a computer, you can get a copy of the plans from Papanui, Riccarton and Fendalton Service Centres, Jellie Park Sports and Recreation Centre and Civic Offices.

ccc.govt.nz/haveyoursay



Kōrero mai | Have your say

193 to 239 **Ilam Road**

3

Te Ara O-Rakipaoa

Nor'west Arc Cycleway

We want to hear your feedback on the options.

University–Jellie Park–Papanui

Help us make it way safer for everyone.

ccc.govt.nz/haveyoursay

Consultation closes Tuesday 12 October 2021

Why we're building a cycleway

We're making it safer to bike, walk and drive with our new cycleway. Separating bikes from cars means there's more space for drivers and cyclists, making it safer for everyone on the road.

Cycleways are a key part of our plan to reduce carbon emissions. They also reduce congestion, improve the health of a city, reduce the long-term costs of infrastructure and build stronger local economies.

Te Ara O-Rakipaoa – Nor'west Arc Cycleway is one of 13 Major Cycleways linking schools, businesses, shopping centres, parks and popular recreation destinations all across Christchurch.

The Major Cycleways are different to other cycle lanes around the city. They are designed to encourage people to ride because they can see it's a safe, convenient option to get where they want to go.

The cycleways we have built so far have been well used and helped increase cycling city-wide. A morning count of people biking into the central city showed that 20 per cent more people were biking in March 2020 than a year earlier. This follows a pattern of yearly increases since we began building the cycleways in 2016.

Way safer for everyone

Proposed road layouts along the route will change to improve safety for everyone.

Signalised crossings on Ilam Road between Jellie Park and Burnside / Cobham Schools and across Wairakei Road at the Aorangi intersection will provide safe crossings for both cyclists and pedestrians.

We're proposing to stop through-traffic and right turns for cars on Aorangi Road, at the Wairakei Road intersection. This busy intersection has safety issues and turning traffic causes congestion at peak times. We considered a fully signalised intersection. However, this option is less pedestrian friendly, reduces the amenity for the shops and may increase traffic using Aorangi Road as a cut through, which does not contribute to creating a safe cycling environment.















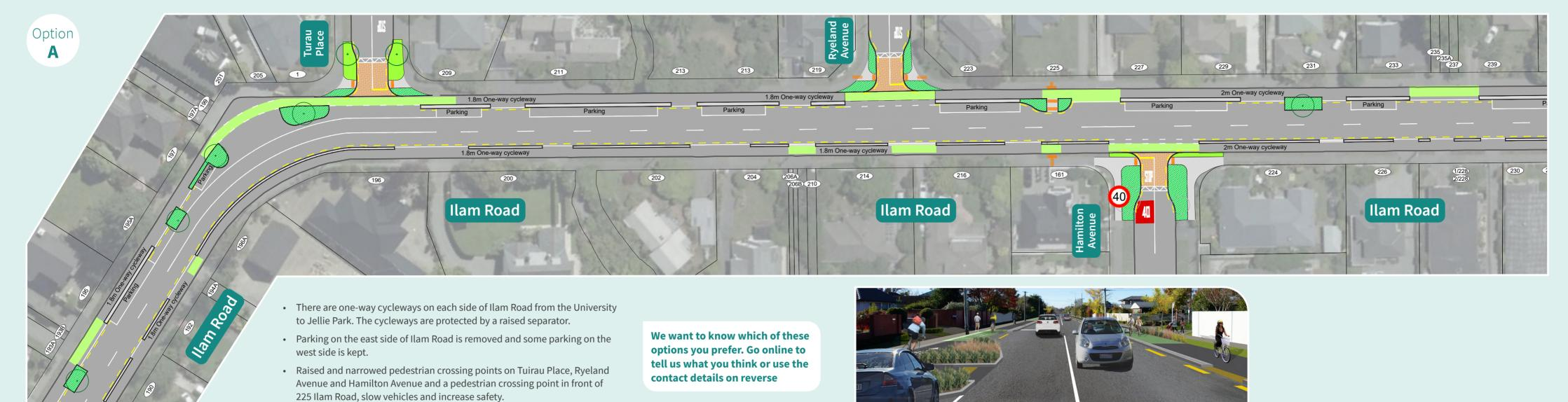


Nor'west Arc Cycleway Section 3

193 to 239 Ilam Road

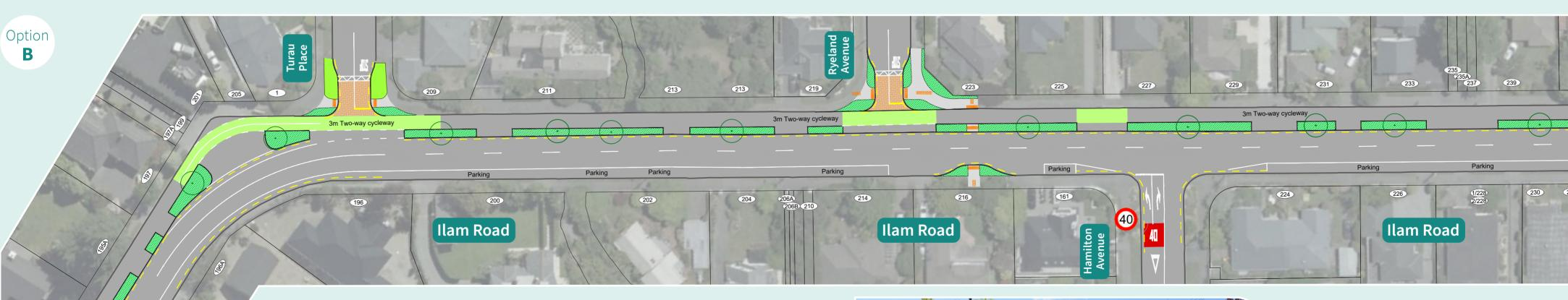
This is map 3 of 9. You can view the whole route, including the planned cycleway on Harewood Road, online ccc.govt.nz/haveyoursay, or pick up any of the other maps from Papanui, Riccarton and Fendalton Service Centres, Jellie Park Sports and Recreation Centre and Civic Offices







Proposed one-way cycleway (Option A) on Ilam Road, near Hamilton Avenue



• There is a two-way cycleway on Ilam Road from the University to Jellie Park. The cycleway is protected by a raised separator planted

• A 40km/h speed limit on Ilam Road improves safety for everyone.

- Parking on the west side of Ilam Road is removed and most parking on
- A raised and narrowed pedestrian crossing point on Tuirau Place and a pedestrian crossing point in front of 223 Ilam Road, slow vehicles and
- A 40km/h speed limit on Ilam Road improves safety for everyone.

We know from speaking with educators that a safe crossing near Ryeland Avenue is important as many parents walk between the nearby primary schools and the kindergarten on Ryeland Avenue.



Proposed two-way cycleway (Option B) on Ilam Road, near Hamilton Avenue

